Appendix D

Historic and Cultural Resources Analysis



October 6, 2014



Mr. Michael Lisenbee **David J. Powers & Associates**1871 The Alameda, STE 200

San Leandro, CA 95126

RE: Cultural Resources Services - Three Addresses, City of Hayward 1277/79 Walpert Street and Two Houses Fronting on 2nd Street

Dear Mr. Lisenbee,

Please let this letter stand as Basin Research Associates' (BASIN) due diligence review of the above properties. This document reports the results of an archaeological records search by the California Historical Resources Information System, Northwest Information Center (CHRIS/NWIC), a limited literature review, consultation with the Native American Heritage Commission, and an architectural review of the built environment by Mr. Ward Hill, consulting architectural historian.

The goal of the proposed studies and field reviews was to determine the presence/absence of cultural resources within and adjacent to the project that may be potential historic resources under local requirements of the City of Hayward and/or the California Environmental Quality Act. The information obtained on the location, type and distribution of any resources will be used in determining any future actions.

LOCATION

The project area is located within the City of Hayward at 1277/79 Walpert Street and two properties fronting on 2nd Street (24249 and 24275). All of the addresses are south of Hayward High School in north Hayward. Water storage tanks are to the west of the Walpert Street property [Figs. 1-3].

SOURCES CONSULTED

A prehistoric and historic site record and literature search was conducted by the California Historical Resources Information System, Northwest Information Center, Sonoma State University, Rohnert Park (CHRIS/NWIC File No. 14-0137 dated August 5, 2014 by Hagel).

The records search included a review of the *Historic Properties Directory* for Alameda County (CAL/OHP 2012a) with the most recent updates of the National Register of Historic Places;

California Historical Landmarks; and, California Points of Historical Interest as well as other evaluations of properties reviewed by the State of California Office of Historic Preservation and *Archeological Determinations of Eligibility for Alameda County* (CAL/OHP 2012b).

Other sources consulted by Basin Research Associates included: California History Plan (CAL/OHP 1973); California Inventory of Historic Resources (CAL/OHP 1976); Five Views: An Ethnic Sites Survey for California (CAL/OHP 1988); and, California Historical Resources – Alameda County (CAL/OHP 2014). The Comprehensive List of Cultural Resources Evaluated in the City of Hayward developed by BASIN for Cultural Resources Review Archaeological and Architectural Resources, City of Hayward General Plan (Basin Research Associates 2001/S-27987) was also consulted

INDIVIDUALS, AGENCIES AND GROUPS

The Native American Heritage Commission (NAHC) was contacted for a search of the *Sacred Lands Inventory* on file with the Commission (Busby 2014).

No other agencies, departments or local historical societies were contacted for this letter report.

RESEARCH FINDINGS

This report was prepared to identify potentially significant archaeological, Native American, or built environment resources listed or eligible for the California Register of Historical Resources (CRHR) within or adjacent to the proposed project areas.

RECORDS SEARCH RESULTS

Eight (8) reports on file with the CHRIS/NWIC include the project area and were completed between 1986 and 2011 for the State Route 238/I-580 Interchange to Industrial Parkway in the City of Hayward. The compliance reports were undertaken primarily by Caltrans cultural resources staff with review by the Federal Highway Administration and the State Historic Preservation Officer ((Fitzgerald 1986/S-12987; Dowdall 1992/S-13610; Hurley 1999/S-22499; O'Conner, et al. 1986/S-27653; Hope 1999/S-28043; Borg and Gualtieri 1992/S-31129; Cannon and Gualtieri 1988/ S-32167; Bright 2011a/S-38751).

The site records and literature search conducted by the CHRIS/NWIC identified no recorded archaeological sites and one built environment resource within the project area. The built environment resource, P-01-011313, is a residence located at 24249 2nd Street and was evaluated as "... does not appear to meet the criteria for listing in the National Register of Historic Places or California Register of Historical Resources, nor does the subdivision, of which it is part" (Bright 2011b/form). The *Historic Properties Directory* lists 24249 2nd Street as code "6Y", determined ineligible for the National Register by consensus (CAL/OHP 2012a with 2004).

NATIVE AMERICAN HERITAGE COMMISSION

The NAHC record search "failed to indicate the presence of Native American resources in the immediate project area" (Pilas-Treadway 2014).

BUILT ENVIRONMENT (see Attachments, Site Forms)

Three built environment resources are included within the project. The two houses on 2^{nd} Street were subject to a field inspection to determine if additional research was necessary. The third house on Walpert Street was researched, recorded and evaluated to determine if it was a resource eligible for inclusion on the CRHR.

The purpose of this memorandum is to provide an historic evaluation and background on the two single-family houses at 24249 and 24275 2nd Street in Hayward, California (APN 445-40-11-3). The State of California, who purchased the two houses in c. 1970 for the State Route 238 Bypass Project, plans to sell the two houses and the adjacent open space to a developer for a multi-unit residential development. The house at 24249 2nd Street is now vacant while a tenant occupies the 24275 2nd Street house.

Building Descriptions - 2nd Street

The two single-family houses at 24249 and 24275 2nd Street occupy one parcel (APN 445-40-11-3). The State of California, who purchased the two houses in c. 1970 for the State Route 238 Bypass Project, plans to sell the two houses and the adjacent open space to a developer for a multi-unit residential development. The house at 24249 2nd Street is now vacant while a tenant occupies the 24275 2nd Street house.

24249 2nd Street [Figs. 4-5]

This wood-frame, rectangular plan house is set back about 20 feet from the street. The front yard has a couple of small trees and a wood plank fence around the perimeter of the lot. A driveway on the north leads to a concrete covered parking area in back. The house has a single-story front section and two-story rear section. The house has a composite cross-gable and hipped roof (covered with asphalt shingles) and exterior horizontal wood siding with a brick facing on the front (east) façade. The house has aluminum frame windows. The entrance porch on the south half of the front façade is recessed below the gable roof.

<u>24275</u> 2nd Street [Figs. 6-7]

The wood-frame, irregular plan house is set back about 20 feet from the street. The house has a projecting gable bay on the south and lower section on the north set back from the front façade. The front yard has dry weeds, a concrete pathway to the front porch and a wood plank fence around the perimeter of the lot. The house has a paved parking area on the north side of the front yard.

The single-story house has across-gable roof covered with asphalt shingles and exterior clapboard siding. Brick facing covers the base and the center of the on the front (east) façade. The house has aluminum frame windows. The central entrance porch is recessed below the gable roof.

Evaluation

The California Department of Transportation evaluated the houses for a Historical Resources

Compliance Report (HRCR) completed in November, 2011 as part of the transfer and disposition of excess state-owned properties in Hayward and Castro Valley along the State Route 238 Hayward Bypass project (see Bright 2011a). According to City of Hayward building permit records, the two houses were constructed in 1956. The HCR concluded that the subdivision including the two houses at 24249 and 24275 2nd Street was ". . . a common and unexceptional example of post-war residential suburban development." The subdivision is not associated with significant historic events or patterns. The houses also are not associated with historically significant persons. The houses consequently are not eligible for the National Register of Historic Places (NRHP) and the CRHR.

The current field review concurs with Bright (2011a-b) on the historic evaluation of 24249 and 24275 2nd Street. The houses are not eligible for the NRHP or the CRHP because they are not significant under Criteria A/1, B/2, C/3 or D/4.

<u>1277-1279 Walpert Street</u> [Figs. 8-9]

The original rectangular shaped lot at 1277-1279 Walpert Street was 25 by 115 feet. The existing duplex is now the only remaining building on a larger parcel (APN 445-0040-0011-03) at the southwest corner of Walpert Street and 2nd Street. A vertical wood plank fence and chain link fence are around the perimeter of the original 1277-79 Walpert Street parcel. This lot does not have any trees but the adjacent lots have medium size trees near the duplex.

The Ranch House Style, rectangular plan wood-frame duplex occupies the length of the parcel (building is 88 feet long on a north/south axis) on the west. The eastern half of the parcel includes a driveway and parking areas in front of the units and small yards. The yard in front of 1279 Walpert Street is separated from the parking area by a white picket fence. The yard has a small lawn and circular planter built of stone. A concrete paved walkway leads to the brick front entrance porch. The front yard of 1277 Walpert Street also has a concrete walkway leading from the parking area to the brick entrance porch. The yard has a small lawn (now largely covered with weeds) and a few shrubs and bushes near the building.

Evaluation

1277-79 Walpert Street is included in the "The List of Designated Properties by Street," in the 2010 *City of Hayward Historic Resources Survey and Inventory Report*, a list based on a reconnaissance survey and not on formal evaluations under any historic resource designation criteria (Circa 2010). The survey results were considered to be an initial assessment of potential historic resources in Hayward. 1277-79 Walpert Street is located in the Focus Survey Area (see Circa 2010) which included Downtown Hayward. The protocols for the Focus Survey Area used a standard reconnaissance survey which included recording basic property data and integrity information based on a windshield survey. No property specific background context research was completed. 1277-79 Walpert Street received an "M" rating indicating it retained a moderate level of historic integrity.

The duplex at 1277-79 Walpert Street appears to retain a good level of historic integrity as it does not appear to have any significant alterations since it was constructed in 1957. However, it is not a sufficiently exceptional or distinguished example of the Ranch House Style in the Hayward area to be eligible under NRHP Criterion C or CRHP Criterion 3. The duplex

individually also does not appear to have significant associations with local themes or cultural patterns of significance, thus the building does not appear to be eligible for the NRHP under Criterion A or CRHP Criterion 1. Historic research did not identify any significant figures (including the original owners Dolores and George Silva, later owners, or any tenants) in local history associated with the duplex, thus the duplex does not appear to be significant under NRHP Criterion B or CRHP Criterion 2.

In summary, the duplex at 1277-79 Walpert Street is not eligible for either the NRHP or CRHP because it is not significant under Criteria A/1, B/2 or C/3. The duplex also is not a contributing resource to a NRHP or a CRHP eligible historic district.

SUMMARY

No further management or mitigation measures are recommended as the archaeological records search and limited literature review, consultation with the Native American Heritage Commission, and an architectural review of the built environment has determined that no properties either listed on or eligible for the NRHP or CRHP are present on the three subject parcels.

CLOSING REMARKS

If I can provide any additional information or be of further service please don't hesitate to contact me.

BASIN RESEARCH ASSOCIATES, INC.

Colin I. Busby, Ph.D., RPA Principal

CIB/dg Enclosures

REFERENCES

Basin Research Associates, Inc.

2001 Cultural Resources Review Archaeological and Architectural Resources, City of Hayward General Plan. MS on file, S-27987, CHRIS/NWIC, Sonoma State

University, Rohnert Park

Borg, Roger (Division Administrator, Federal Highway Administration and Kathryn Gualtieri (State Historic Preservation Officer)

Revised Finding of Effect for the Proposed Route 238 Realignment From near

Industrial Parkway to the Route 238/I-580 Interchange in the City of Hayward, Alameda County. 04-ALA-238, P.M. 9.2/14.2 04208 - 155300. MS on file, S-31129, CHRIS/NWIC, Sonoma State University, Rohnert Park.

Bright, Douglas A. (Caltrans District 04)

- 2011a Historical Resources Compliance Report, 04 ALA 238, Excess Parcels, Project 0400000427 (EA 15531) Hayward 238 Bypass Project [Alameda County]. MS on file, S-38751, CHRIS/NWIC, Sonoma State University, Rohnert Park.
- Primary Record and Building, Structure, and Object Record forms, P-01-011313 (residence located at 24249 2nd Street, Hayward). On file, a residence located at 24249 2nd Street CHRIS/NWIC, Sonoma State University, Rohnert Park

Busby, Colin I. (Basin Research Associates)

- 2014a Letter to Ms. Cynthia Gomez, Native American Heritage Commission Executive Secretary, Native American Heritage Commission, Sacramento, CA. Regarding: Request for Review of Sacred Lands Inventory Walpert and 2nd Street Project, City of Hayward, Alameda County. Dated August 5, 2014.
- California (State of), Department of Parks and Recreation, Office of Historic Preservation (CAL/OHP)
 - The California History Plan. Volume One Comprehensive Preservation Program. Volume Two Inventory of Historic Features.
 - 1976 California Inventory of Historic Resources. Reviewed by the CHRIS/SSJV, CSU, .Bakersfield.
 - 1988 Five Views: An Ethnic Sites Survey for California.
 - 2001 California State Law and Historic Preservation: Statutes, Regulations and Administrative Policies Regarding Historic Preservation and Protection of Cultural and Historical Resources. Technical Assistance Series 10.
 - User's Guide to the California Historical Resources Status Codes & Historic Resources Inventory Directory. Technical Assistance Bulletin 8. November.
 - [Historic Properties Directory] Directory of Properties in the Historic Property Data file for Alameda County (includes National Register of Historic Places status codes, California Historical Landmarks and California Points of Historical Interest listings, etc.). Reviewed by the CHRIS/NWIC, Sonoma State University, Rohnert Park [most recent available as of 8/5/2014.].
 - Archaeological Determinations of Eligibility for Alameda County. Reviewed by the CHRIS/NWIC, Sonoma State University, Rohnert Park [most recent available as of 8/5/2014.].
 - [List] California Historical Resources Alameda County [including National Register, State Landmark, California Register, and Point of Interest]. http://ohp.parks.ca.gov/ListedResources/?view=county&criteria=1 accessed 8/12/2012.

Cannon, Bruce E. (Division Administrator, Federal Highway Administration and Kathryn Gualtieri (State Historic Preservation Officer)

Finding of Effect for the Proposed Route 238 Realignment Industrial Parkway to the Route 238/I-580 Interchange in the City of Hayward, Alameda County. 04-ALA-238, P.M. 9.3/14.7 04208 - 155300. MS on file, S-32167, CHRIS/NWIC, Sonoma State University, Rohnert Park.

Circa

2010 Historic Property Development. City of Hayward Historical Resources Survey & Inventory Report, Final. MS on file, Basin Research Associates, San Leandro. July 2010.

Dowdall, Katherine M. (Caltrans District 04)

Negative Archeological Survey Report, proposed Improvements to Route 238, 04-Ala-238 P.M. 9.3/14.2 Charge Unit 4208, EA 155300. Addendum Number 4. Improvement of Route 238 [Mission Boulevard]. MS on file, S-13610, CHRIS/NWIC, Sonoma State University, Rohnert Park.

Fitzgerald, Richard (Caltrans District 04)

Negative Archaeological Survey Report, proposed Improvements to Route 238, 04-ALA-238 Post Mile 9.3/14.7 Charge Unit 04208, EA 155300. MS on file, S-12987, CHRIS/NWIC, Sonoma State University, Rohnert Park.

Hagel, Lisa (CHRIS/NWIC staff)

2014 Records Search, [David J.] POWERS – Walpert [County]. CHRIS/NWIC File No. 14-0153, Sonoma State University, Rohnert Park. Dated 8/05/2014.

Hope, Andrew (Caltrans District 04)

Revised Finding of Adverse Effect Addendum for the Proposed Route 238 Realignment From the Route 238 / I-580 Interchange to Industrial Parkway in the City of Hayward, Alameda County. 04-ALA-238, P.M. 9.2/14.2 EA 155300. MS on file, S-28043, CHRIS/NWIC, Sonoma State University, Rohnert Park.

Hurley, Marianne (Caltrans District 04)

Fourth Addendum Historic Property Survey Report for the Proposed Route 238 Realignment From the Route 238 / I-580 Interchange to Industrial Parkway in the City of Hayward, Alameda County. 04-ALA-238 KP 14.8/23.3 (PM 9.2/14.2) EA 04-172-155300. May. MS on file, S-22499, CHRIS/NWIC, Sonoma State University, Rohnert Park.

O'Conner, Denise, Gregory King, Richard Fitzgerald, Robert Gross and Glen Gmoser (Caltrans District 04, Environmental Analysis Branch)

Historic Property Survey Report 04-ALA-238 P.M. 9.3/14.7 Construction of the New Alignment for Route 238 in the City of Hayward, Alameda County. 04208-155300 [with Appendix A Negative Archaeological Survey Report and Appendix B Historical Architectural Survey Report]. MS on file, S-27653, CHRIS/NWIC, Sonoma State University, Rohnert Park.

Pilas-Treadway, Debbie (Native American Heritage Commission)

Letter to Colin Busby, Basin Research Associates, CA. Regarding: [Request for Review of Sacred Lands Inventory] Walpert and 2nd Street Project, Alameda County. Dated August 26, 2014.

United States Department of Interior, Geological Survey (USGS)

Hayward, CA (Quadrangle). Topographic map, 7.5 minute series. United States Geological Survey, Menlo Park.

Abbreviations

n.d. no date

v.d. various dates

N.P. no publisher noted

n.p. no place of publisher noted

The abbreviated phrase "CHRIS/NWIC, Sonoma State University, Rohnert Park" is used for material on file at the California Historical Resources Information System, Northwest Information Center, Sonoma State University, Rohnert Park.

ATTACHMENTS

FIGURES

FIGURE 1	General Project Location									
FIGURE 2	Project Location (USGS Hayward, CA 1993)									
FIGURE 3	Aerial View of Project Area									
FIGURE 4	24249 2nd Street – Front façade, view to the southwest									
FIGURE 5	24249 2nd Street – Rear of house, view to the northeast									
FIGURE 6	24275 2nd Street – Front façade, view to the south									
FIGURE 7	24275 2nd Street – Front façade, view to the west									
FIGURE 8	1277 Walpert Street – Front façade, view to the southwest									
FIGURE 9	1279 Walpert Street – Front façade, view to the west									
	SITE FORMS									
FORM 1	24249 2 nd Street, Hayward (D. Bright, Caltrans, September 2011) with Historic Properties Directory Page									
FORM 2	1277-1279 Walpert Street, Hayward (Ward Hill, September 2014)									

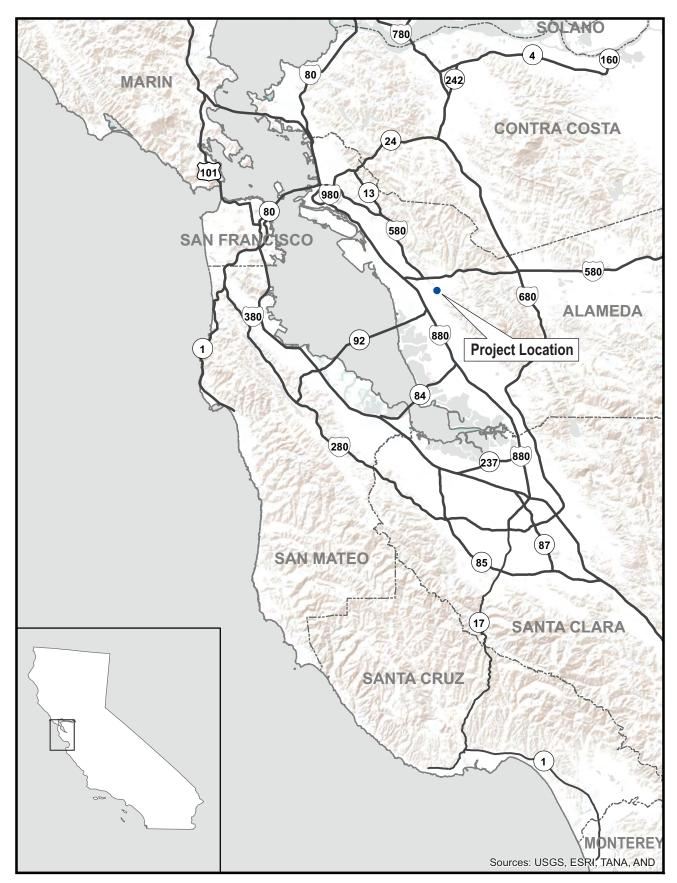


Figure 1: General Project Location

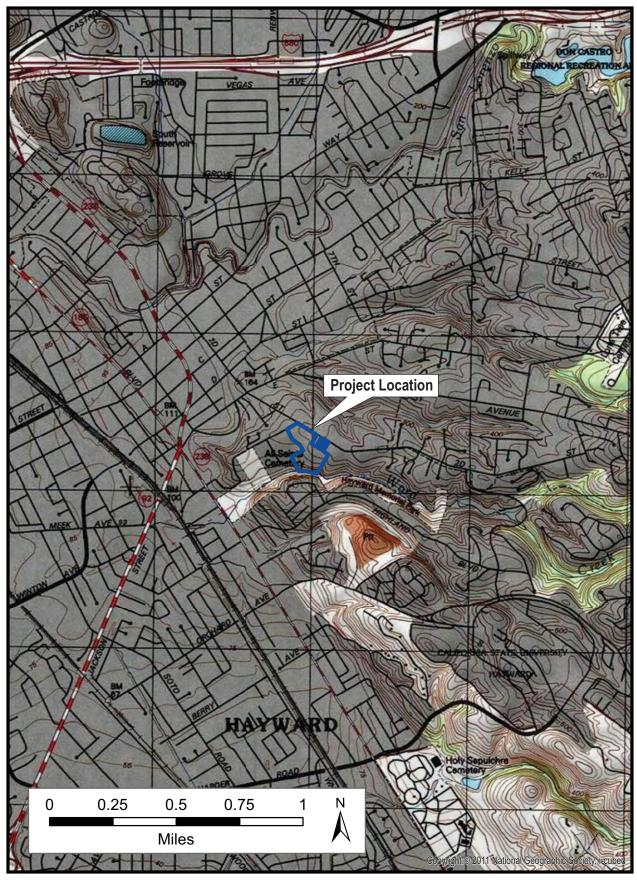


Figure 2: Project Location (USGS Hayward, CA 1993)

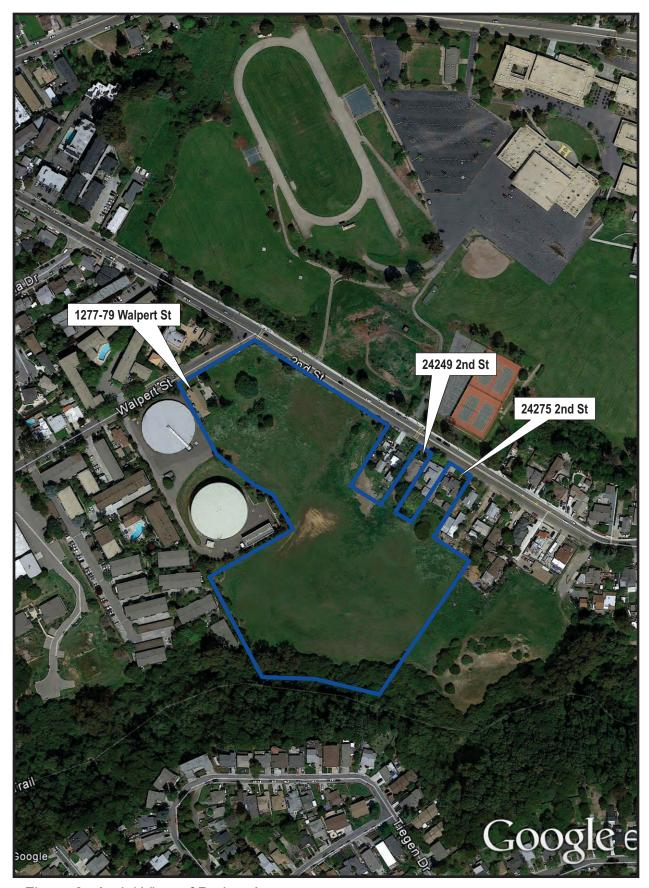


Figure 3: Aerial View of Project Area



Figure 4: 24249 2nd Street – Front façade, view to the southwest



Figure 5: 24249 2nd Street – Rear of house, view to the northeast



Figure 6: 24275 2nd Street – Front façade, view to the south



Figure 7: 24275 2nd Street – Front façade, view to the west



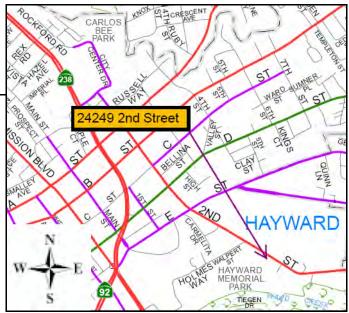
Figure 8: 1277 Walpert Street – Front façade, view to the southwest



Figure 9: 1279 Walpert Street – Front façade, view to the west

State of California — The R	Resources Agency		Primary #	P-01-011	1313
DEPARTMENT OF PARKS	AND RECREATION		HRI#		
PRIMARY RECOR	RD		Trinomial		
			NRHP Sta	tus Code:	
			Other Listi	ngs	
		Review Code	Reviev	Ŭ	Date
*Resource Name or #:	24249 2 nd Street, Hayward	Caltr	ans Map R	eference l	No.:
P1. Other Identifier:	A11.	County/Douts/D	tmile. AT A C	220 12 2517	12.266
*P2. Location: *a. County b. Address	Alameda 24249 2 nd Street	County/Route/Post	tmile: ALA-Z	238-12.251/	12.266
D. Address City			Zip 94	5/11	
*c. UTM: USGS Quad:	Hayward Hayward	d. UTM:	_ _∠ ıp <u>94</u>	541	
*e. Other Locational Data (G. OTIVI.			
*P3a. Description: (Briefly des					
partial masonry veneer. The r existent eaves and is topped v	imal home rests on a concrete for esidence consists of two bays with with composition shingles. The st there is an exterior chimney along	th six steps leading up reet facing windows a	to a covered to be a	d porch. The	roof has shallow to non-
*P3b. Resource Attributes:	HP2 (Single Family Property				<u> </u>
**P4. Resources Present:	x Building Elements of District	Structure Other	Object	Site	District
P5a	Elements of District	Otriei		24249 2 9/8/201	otion of Photo: ond Street, Hayward, 1, camera facing south
		AL AL	*P	6. Date Co c. 1950	onstructed/Age:
1					Prehistoric Both and Address: California
		12 1 1 1 1 1 1 1 1 1 1 1 1 1 1 1 1 1 1		PO Box	23440
				Oakland	d CA, 94623
			4		
			*P	8. Record	•
				Douglas	
					nia Department of
				Transpo	ortation and Ave.
				Oakiano	d, CA 94612
7 2 3	Green				
		-	*0	9. Date Re	ecorded:
1	-				ber, 2011
			*P	10. Type of Reconnai Descril	Survey: x Intensive ssance Other
*P11. Report Citation: I	HRCR - Project 0400000427 (EA	15531; Hayward Exc	ess Parcel Ev	valuations)	
*Attachments:NONE	Map SheetContinua	ation Sheet	x_Building, S	Structure an	d Object Record
Linear Resource Record	Archaeological Record	District Record		tion Record	
Artifact Record	Photograph Record	Other (List):			

State of California — The	e Resources Agency:	Primary #
DEPARTMENT OF PARK	(S AND RECREATION	HRI#:
BUILDING, STR	CUCTURE, AND OBJEC	CT RECORD
*Resource Identifier:	24249 2 nd Street, Hayward	Map Reference No.: *NRHP Status Code: 6Z
B1. Historic Name:		
B2. Common Name:	24249 2 nd Street, Hayward	County/Route/Postmile: ALA-238-12.251/12.266
B3. Original Use:	Single Family Residence	B4. Present Use: Single Family Residence
*B5. Architectural Style:	Post-War Minimal	
*B6. Construction Histo	c. 1950	
* B7. Moved? <u>x</u> No	Yes Unknown Date:	n/a Original Location: n/a
*B8. Related Features (d	describe below):	
None	,	
B9a. Architect: unknow	vn	B9b. Builder: unknown
*B10. Significance: The	me: n/a	Area: n/a
Period of Significand		
The residence at 2424	9 2 nd Street does not appear to meet the	he criteria for listing in the National Register of Historic
Places or California R	legister of Historical Resources, nor d	oes the subdivision, of which it is a part. The subdivision is a
		l suburban development, with repetitive building types arranged
		est examples of the post-war minimal ranch style, and many of
them have been substa		
		mportant associations with historic events significant within our
		on A / CRHR Criterion 1). Available evidence does not suggest
		riated with the property, so it does not appear eligible under ample of the post-war minimal style, common in California during
		for its design, layout, or construction methods. Neither the
		ve architectural characteristics (Criteria C and 3). In rare instances,
		ormation about historic construction materials or technologies
		ted and does not appear to be a principal source of important
information in this reg		
The residence at 2424	9 2 nd Street has been evaluated in acc	ordance with Section 15064.5(a)(2)-(3) of the CEQA
Guidelines, using the	criteria outlined in Section 5024.1 of	the California Public Resources Code. It does not meet the
significance criteria as	s outlined in these guidelines.	
B11. Additional Resource	oo Attributos: None	
	eda County Property Records	A THE STATE OF THE
B13. Remarks: None.		CARLOS CARLOS BEE PARK
B14. Evaluator: Douglas	Bright	PARK PARK
DIT. Evaluator. Douglas	Digit	PARK PARK PARK PARK PARK PARK PARK PARK
Date of Evaluation: Sept	ember, 2011	ST THE MER AND THE
		The same of the sa
(This space re	served for official comments.)	A STATE OF S
		24249 2nd Street



Caltrans DPR 523B (11/94) Page 2 of 2

-NUMBER	PRIMARY-#	STREET.ADDRESS	NAMES	CITY.NAME	OWN	YR-C	OHP-PROG	PRG-REFERENCE-NUMBER	STAT-DAT	NE
							PROJ. REVW.	FHWA950601A	10/20/95	63
103866	01-008544	4556 THORNTON AVE		FREMONT		1920	HIST.RES.	DOE-01-95-0002-0000	10/20/95	65
							PROJ.REVW.	FHWA950601A	10/20/95	63
103865	01-008543	4568 THORNTON AVE		FREMONT		1910	HIST.RES.	DOE-01-95-0001-0000	10/20/95	61
10000		TOTAL STREET, TITLE					PROJ.REVW.	FHWA950601A	10/20/95	65
000012	01-005773	5698 TURBAN CT		FREMONT	U		PROJ.REVW.	HUD881205K	01/04/89	63
100000000000000000000000000000000000000			WATERTO MILLO		U	0			01/04/03	71
010124	01-003257	VALLEJO ST	VALLEJO MILLS	FREMONT			HIST.SURV.	4538-0014-0002		
010125	01-003258	VALLEJO ST	J J VALLEJO MILL	FREMONT	U	0	HIST.SURV.	4538-0014-0003		71
010151	01-003284	VALLEJO ST	MISSION SAN JOSE, MISSION SAN JOSE	FREMONT	P		HIST.SURV.	4538-0018-9999		35
123741	01-010348	41888 VARGAS RD		FREMONT	P	1906	HIST.RES.	DOE-01-99-0090-0000	12/27/99	
							PROJ.REVW.	FHWA991122A	12/27/99	63
150982		42200 VARGAS RD	TELLES RANCH	FREMONT	P	1895	HIST.RES.	DOE-01-03-0145-0000	03/19/03	28
							PROJ.REVW.	HHWA020805D	03/19/03	25
067431	01-001767	325 WALNUT AVE		FREMONT	P	0	HIST.RES.	DOE-01-90-0015-0000	06/11/90	
							PROJ. REVW.	FHWA900515A	06/11/90	
067432	01-001768	1240 WALNUT AVE		FREMONT	P	0	HIST.RES.	DOE-01-90-0016-0000	06/11/90	
							PROJ.REVW.	FHWA900515A	06/11/90	63
067430	01-001766	1365 WALNUT AVE		FREMONT	P	0	HIST RES.	DOE-01-90-0014-0000	06/11/90	63
							PROJ.REVW.	FHWA900515A	06/11/90	63
010160	01-003293	WASHINGTON BLVD	VALLEJO HOME, VALLEJO HOME SITE	FREMONT	M	1839	HIST.SURV.	4538-0027-0000		71
010162	01-003295	WASHINGTON BLVD	OHLONE INDIAN CEMETERY	FREMONT	P		HIST.SURV.	4538-0029-0000		71
	01-010347	2473 WASHINGTON BLVD	STORES THE THE STORES	FREMONT	P		HIST.RES.	DOE-01-99-0089-0000	12/27/99	6
	100 000000						PROJ.REVW.	FHWA991122A	12/27/99	6
010114	01-003247	SR 84	ROSEWARNES UNDERPASS, BRIDGE #33-3	(VIC) FREMONT	S	1906	HIST.SURV.	4538-0005-0000		71
010113	01-003246	SR 84	RICHMOND BR., BR. 33-36	(VIC) FREMONT	S	1928	HIST.SURV.	4538-0004-0000		71
	01-003248	SR 84	FARWELL UNDERPASS, BR. 33-35	(VIC) FREMONT	S	1932	HIST.SURV.	4538-0006-0000		71
	01-003249	SR 84	EAST BRIGHTSIDE TUNNEL, BR. 33-37	(VIC) FREMONT	S	0	HIST.SURV.	4538-0007-0000		71
098166	01-008382		UKRAINA; AGAPIUS HONCHARENKO FARMS	HAYWARD	M	1873	HIST.RES.	SHL-1025-0000	11/24/97	10
							ST. HS. LDMK	01-0027	11/24/97	7
164359			OLIVER SALT CO. ARCHIMEDES SCREW W	HAYWARD	P		PROJ.REVW.	COE010625A	10/19/01	6
010213	01-003343	2ND ST	STANDON HALL, THE CASTLE	HAYWARD	P		HIST.SURV.	4540-0032-0000		3
		22824 2ND ST	ALL SAINTS CHURCH	HAYWARD	U		HIST.RES.	DOE-01-91-0005-0000	12/16/91	
				191610000			HIST.RES.	DOE-01-88-0002-0000	01/14/88	25
							PROJ.REVW.	FHWA861113A	01/14/88	
179072		23946 2ND ST		TIPATION INTO	p	1045			05/26/10	
			PRATERIOR	HAYWARD		1940	PROJ.REVW.	HUD100512I		
065001	01-005/56	24077 2ND ST	RESIDENCE	HAYWARD	U		HIST.RES.	DOE-01-86-0001-0000	12/23/86	
							PROJ.REVW.	FHWA861113A	12/23/86	
186795		24249 2ND ST		HAYWARD	S	1950	PROJ. REVW.	FHWA861113A	10/21/11	
186796		24517 2ND ST		HAYWARD	S	1950	PROJ. REVW.	FHWA861113A	10/21/11	
186797		24529 2ND ST		HAYWARD	S	1950	PROJ.REVW.	FHWA861113A	10/21/11	6
010180	01-003310	21651 3RD ST	LAUREL DISTRICT SCHOOL	HAYWARD	P		HIST.SURV.	4540-0001-0000		71
066834	01-001762	22671 3RD ST		HAYWARD	U		PROJ. REVW.	HUD880621K	09/08/88	6
186791		22642 4TH ST		HAYWARD	S	1940	PROJ.REVW.	FHWA861113A	10/21/11	
186792		22646 4TH ST		HAYWARD	S	1940	PROJ.REVW.	FHWA861113A	10/21/11	
186793		22750 4TH ST		HAYWARD	S	1925	PROJ.REVW.	FHWA861113A	10/21/11	
186794		22758 4TH ST		HAYWARD	S	1925	PROJ.REVW.	FHWA861113A		
180334					p	1925			10/21/11	
		22767 6TH ST		HAYWARD			PROJ.REVW.	HUD101025D	11/17/10	
166009		22765 7TH ST	harman mana and an analysis an	HAYWARD	P	1950	PROJ.REVW.	HUD070504B	05/14/07	
010204	01-003334	A ST	HAYWARD HOTEL, HAYWARD HOTEL SITE	HAYWARD	P		HIST.SURV.	4540-0023-0000		71
077427	01-006855	550 A ST		HAYWARD	U	1915	PROJ.REVW.	HUD920501B	07/29/92	6
077426	01-006854	558 A ST		HAYWARD	U	1915	PROJ.REVW.	HUD920501B	07/29/92	6
077425	01-006853	572 A ST		HAYWARD	U	1915	PROJ.REVW.	HUD920501B	07/29/92	6
077421	01-006849	578 A ST		HAYWARD	U	1915	PROJ.REVW.	HUD920501B	07/29/92	

P3b. Resource Attributes: <u>HP3 — Multiple Family Property</u>

P4. Resources present:
☐ Building ☐ Structure ☐ Object ☐ Site ☐ District

State of California – The Resources Agency	Prima	ary #		
DEPARTMENT OF PARKS AND RECREATION	HRI#			
PRIMARY RECORD	Trino	mial		
	NRH	P Status Code <u>6Z</u>		
	Other Listings			
		er		
Page <u>1</u> of <u>6</u>	Resource Name or #:	1277-1279 Walpert Street		
P1. Other Identifier: P2. Location: Not for Publication a. County Alameda	□ Unrestricted			
b. USGS 7.5' Quad, Hayward, Calif.	Date 1993	T3S R2W; unsectione	d;	Mount Diablo B.M.
c. Address 1277-79 Walpert Street		City Hayward	Zip 94541	-
d. UTM: Zone 10; mE / mN e. Other Locational Data:	N			APN 445-0040-011-03
P3a. Description				
The original rectangular shaped lot at 1277- he larger parcel APN 445-0040-0011-03 at the 1070s greated the larger parcel that is	the southwest corner of	Walpert Street and 2 nd Street	. State of Ca	alifornia land acquisition

in the 1970s created the larger parcel that included the parcel with the duplex. A vertical wood plank fence and chain link fence are around the perimeter of the original 1277-79 Walpert Street parcel. This lot does not have any trees but the adjacent lots have medium size trees near the duplex.

The Ranch House Style, rectangular plan wood-frame duplex occupies the length of the parcel (the building is 88 feet long on a north/south axis) on the west. The eastern half of the parcel includes a driveway and parking areas in front of the units and small yards. The yard in front of 1279 Walpert Street is separated from the parking area by a white picket fence. The yard has a small lawn and circular planter built of stone. A concrete paved walkway leads to the brick front entrance porch. The front yard of 1277 Walpert Street also has a concrete walkway leading from the parking area to the brick entrance porch. The yard has a small lawn (now largely covered with weeds) and a few shrubs and bushes near the building.

P7. Owner and Address State of California Department of Transportation Sacramento, CA P8. Recorded by: Ward Hill, M.A. 1933 Davis Street, Suite 210 San Leandro, CA 94577 P9. Date Recorded September 2014 P10. Survey Type: <u>Intensive</u>

P5b. Description of Ph	oto:
Front façade, with 1277	Walpert on the
right - view to the south	•
P6. Date Constructed/	_
☐ Historic ☐ Prehist	oric 🔲 Both

Basin Research Associates, Inc.

P11. Report Citation: Cultural Resources Services - Three Addresses, City of Hayward, 1277/1279 Walpert Street and Two Houses Fronting on 2nd Street (Basin Research Associates, October 2014)

Attachments: NONE		☐ Sketch Map		ation Sheet	□ Building, S	Structure and Object Re	cord
☐ Archaeological Record	☐ District Record	Linear Feat	ture Record	☐ Milling S	tation Record	☐ Rock Art Record	Artifact Record
☐ Photograph Record [Other (List)						

State of California – The Resources Agency
DEPARTMENT OF PARKS AND RECREATION
BUILDING. STRUCTURE AND OBJECT RECORD

HRI#	

NRHP Status Code 6Z

		NKIIF Stati	us code 02
Page	e <u>2 of 6</u> Reso	urce Name or #: 1277-1279 Walpe	rt Street
21	Historic Name: None		
	Common Name: None		
	Original Use: Residential	B4. Present U	se: Residential
	Architectural Style: Ranch House Style		
	Construction History:		
	house was originally constructed in 1957. A plear to have had any significant exterior alteration		nroom remodeling in 1981. The duplex does no
37.	Moved? ☐ No ☐ Yes ☐ Unknown	Date: Original Location	on:
	Related Features:		
39a.	Architect: N/A	B9b. Builder: <u>U</u>	Inknown
310.	Significance: Theme N/A	Area N/A	
	Period of Significance N/A	Property Type N/A	Applicable Criteria N/A
lohn	Malnort the etreet's namesake was an early	owner of the parcel at the couthwes	t corner Walnert Street and 2 nd Street according

John Walpert, the street's namesake, was an early owner of the parcel at the southwest corner Walpert Street and 2nd Street according to the *Historical Atlas of Alameda County* (1876). The 1876 Hayward Directory lists "John Walpurt" (sic) in Hayward living on 15 acres (Eden Writers 1975:25). A native of Germany born in 1826, John Walpert moved to the United States in 1853, moving to the Hayward area in the late 1850s. Walpert mined for gold initially near Placerville, but his unsuccessful efforts led to him moving to San Francisco where he worked as a dish washer. He then worked for John Horner's farm near Mission San Jose before returning to the gold country where Walpert found over \$1,000 in gold by placer mining. Walpert returned to Alameda County and purchased 100 acres near Decoto (now Union City). In 1869, Walpert purchased the 15 acre parcel at what is now Walpert Street and 2nd Street where he erected his home (no longer extant) and planted orchards. Walpert added to his land holdings over the years until by 1900 he owned over 4,000 acres in southeast Alameda County (his descendants sold off the property in 1960, see *The Daily Review* 1971). He married Mary Rhumann and had two daughters (Lillian and Clara) and one son, Oscar (Sandoval 1964:11).

A 1939 aerial of the parcel on file at the Hayward Area Historical Society shows a house near the Walpert and 2nd Street (originally Buena Vista Street) corner surrounded by an orchard. The orchard occupied the area where the duplex at 1277-79 Walpert is today. A ca. 1905 Neo-Classical house (no longer extant) at 1299 Walpert Street near the Walpert and 2nd Street corner was still standing, but vacant and boarded up, in July, 1986 (California Department of Transportation 1986: Appendix A Evaluation Form for 1299 Walpert Street. The Evaluation Form did not identify the original owner of the house).

(see continuation sheet)

B11. Additional Resource Attributes: (List attributes and codes)

B12. References:

(see continuation sheet)

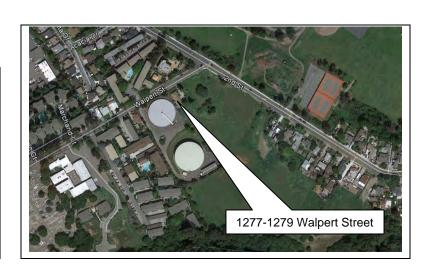
B13. Remarks:

B14. Evaluator Ward Hill, Architectural Historian

Date of Evaluation: September 2014

(This space reserved for official comments)

DPR 523L (1/95)



State of California – The Resources Agency DEPARTMENT OF PARKS AND RECREATION CONTINUATION SHEET

	Primary #		
	HRI #		
	Trinomial		
Resource Name or #:	1277-1279 Walpert Street		
	Date: September 2014	⊠ Continuation	☐ Update

P3a. Continued

Page 3 of 6

Recorded by Ward Hill

The two units are at the north (1277) and south (1279) ends of the duplex, separated by garages. The duplex has exterior rustic siding (with a brick base on the north) and a low hipped roof covered with asphalt shingles. The front façade on the east has the main entrances to the two units, flanked by windows. Tripartite aluminum frame windows with casements framing a center fixed window are adjacent to each entrance door. A shed roof supported by two square posts extends out over each entrance porch. The side and rear facades also have aluminum sliders.

Inside the two units have identical floor plans (approximately 1,000 square feet each), one a mirror image of the other (the interior of 1277 Walpert was not accessible), with a total of six rooms (living room, dining room, two bedrooms, kitchen, and utility room, and a bathroom). The rooms are finished with plain sheetrock. The center of the building also has a single-car garage connected to each unit. The front entrance door opens directly into the living room. A door from the living room to a hallway provides access to the two bedrooms. Another door from the living room leads to the kitchen on the west. A door from the kitchen provides a rear exit to the small back yard. Another door from the kitchen opens to the utility room which has access to the garage.

B10. Continued

The duplex at 1277-79 Walpert Street was built by George Silva who originally applied for a foundation permit in 1955 (City of Hayward building permit # 42886- 1955-1957). The permits for the building were issued over the next two years. The framing and fixtures permits were issued in June 1956 and the final gas and plumbing inspections did not occur until June 1957. George M. Silva and wife Dolores are first listed in the Hayward City Director at 1279 Walpert Street in 1959. Mr. Silva worked as a mechanic for Lockheed Air Craft in Oakland; no occupation is indicated for Mrs. Silva. A tenant, Anna Francone, occupied the adjacent unit at 1277 Walpert Street. Ms. Francone worked as an office secretary at Conseco. In the 1962 City Directory she is listed as a stenographer living at 1277 Walpert Street. In the 1964 City Directory George Silva was now listed as a mechanic for American Airlines.

The Silvas apparently owned and occupied the building until ca. 1970 when the California Department of Transportation purchased this parcel and adjacent parcels for the proposed Route 238 Realignment Project. According to the 1970 Hayward City Directory, Patricia Yurk, a clerk with General Electric, and Paul Yurk, who worked for Western Electric, occupied 1279 Walpert Street. Various members of the Fern family occupied the units during the 1970s. In 1971 David Fern (no occupation indicated) is listed at 1277 Walpert Street. In 1976, Carol Fern, a supervisor for the Maurice Johns Corporation, lived at 1277 Walpert Street. In 1979, Jeff Fern, a teacher at Fremont School, and his wife Pat occupied 1277 Walpert Street while Christofer Fern, a warehouseman at Montgomery Ward's lived at 1279 Walpert Street. The building has not been significantly altered since construction in 1957. In 1981 a plumbing permit was issued for a bathroom remodeling. The unit at 1279 Walpert Street is occupied by a tenant now and the 1277 Walpert unit is vacant. The State of California continues to own the duplex.

Evaluation

1277-79 Walpert Street is included in the "The List of Designated Properties by Street," in the 2010 *City of Hayward Historic Resources Survey and Inventory Report*, a list based on a reconnaissance survey and not on formal evaluations under any historic resource designation criteria (Circa July 2010). The Survey results were considered to be an initial assessment of potential historic resources in Hayward. The consultant "Circa" conducted two surveys of Hayward in 2009: one of the Downtown Hayward area referred to as the "Focus Survey Area." 1277-79 Walpert Street is located in the Focus Survey Area. The Focus Survey Area was a standard reconnaissance survey, recording basic property data and integrity information, based on a windshield survey. 1277-79 Walpert Street received an "M" rating indicating it retains a moderate level of historic integrity.

The duplex at 1277-79 Walpert Street appears to retain a good level of historic integrity. The duplex does not appear to have any significant alterations since it was constructed in 1957. The duplex is not a sufficiently exceptional or distinguished example of the Ranch House Style in the Hayward area to be eligible under National Register Criterion C or California Register Criterion 3. The duplex individually also does not appear to have significant associations with local themes or cultural patterns of significance, thus the building does not appear to be eligible for the National Register under Criterion A or California Register Criterion 1. Historic research did not identify any significant figures (including the original owners Dolores and George Silva, later owners, or any tenants) in local history associated with the duplex, thus the duplex does not appear to be significant under National Register Criterion B or California Register Criterion 2.

In conclusion, 1277-79 Walpert Street is not eligible for the National Register because it is not significant under National Register Criteria A, B or C. The duplex also is not a contributing resource to a National Register or a California Register eligible historic district.

State of California – The Resources Agency
DEPARTMENT OF PARKS AND RECREATION
CONTINUESTICAL SHEET

Primary #_	
HRI #	
Trinomial	

CONTINUATION SHEET	Trinomial	
Page <u>4 of 6</u>	Resource Name or #: 1277-1279 Walpert Street	
Recorded by Ward Hill	Date: September 2014 ⊠ Continuation ☐ Update	

B12. References, continued

Alameda County Assessor Block Book 81D-1355-1,2 (1957) on file at the Hayward Area Historical Society.

California Department of Transportation, District 4. Historic Properties Survey Report – Construction of New Alignment for Route 238 in the City of Hayward, California. June, 1986.

Circa: Historic Property Development. City of Hayward Historical Resources Survey & Inventory Report, Final. July, 2010.

City of Hayward Building Permits # 42886 (Building, Electrical and Plumbing) for 1277-79 Walpert Street, Hayward, owner George Silva. On file at the City of Hayward Building Department.

The Eden Writers. Hayward ... The First 100 Years. Hayward Centennial Committee, 1975.

"John Walpert" Alameda County, 1910 United States Federal Census.

KCE Matrix consulting engineers. Phase 1 Environmental Site Assessment Report, 1279 Walpert Street, Hayward, CA 94541. June 6, 2014.

"Last descendant of pioneer dies," obituary of Anna May Walpert, wife of Oscar Walpert, The Daily Review, April 15, 1971, pg. 10.

Polk's City of Hayward City Directory, 1955-1979.

Sandoval, John, "Many Germans in Mt. Eden," The Daily Review, July 12, 1964, pg. 11.

Thompson & West. The New Historical Atlas of Alameda County, 1878. Thompson & West, Oakland, California.

P5a. Continued



1279 Walpert Street, front façade, with garages on the right - view to the west

Primary #	
HRI #	
Trinomial	

CON	ITIN	UATI	ION	SH	EET

Page <u>5 of 6</u> Resource Name or #: <u>1277-1279 Walpert Street</u>

Recorded by Ward Hill Date: September 2014 ☐ Continuation ☐ Update

P5a. Continued



1277 Walpert Street, front façade - view to the southwest



1279 Walpert Street, interior view, living room

State of California – The Resources Agency DEPARTMENT OF PARKS AND RECREATION

LOCATION MAP

Primary #_	
HRI#	
Trinomial _	

Page 6 of 6 Resource Name or #: 1277-1279 Walpert Street

USGS <u>Hayward, Calif. 1993</u>

Date: <u>September 2014</u> ⊠ Continuation ☐ Update

